PECATONICA FLOODPLAIN RESTORATION

ROBERT D HANSIS

WI DEPARTMENT OF NATURAL RESOURCES

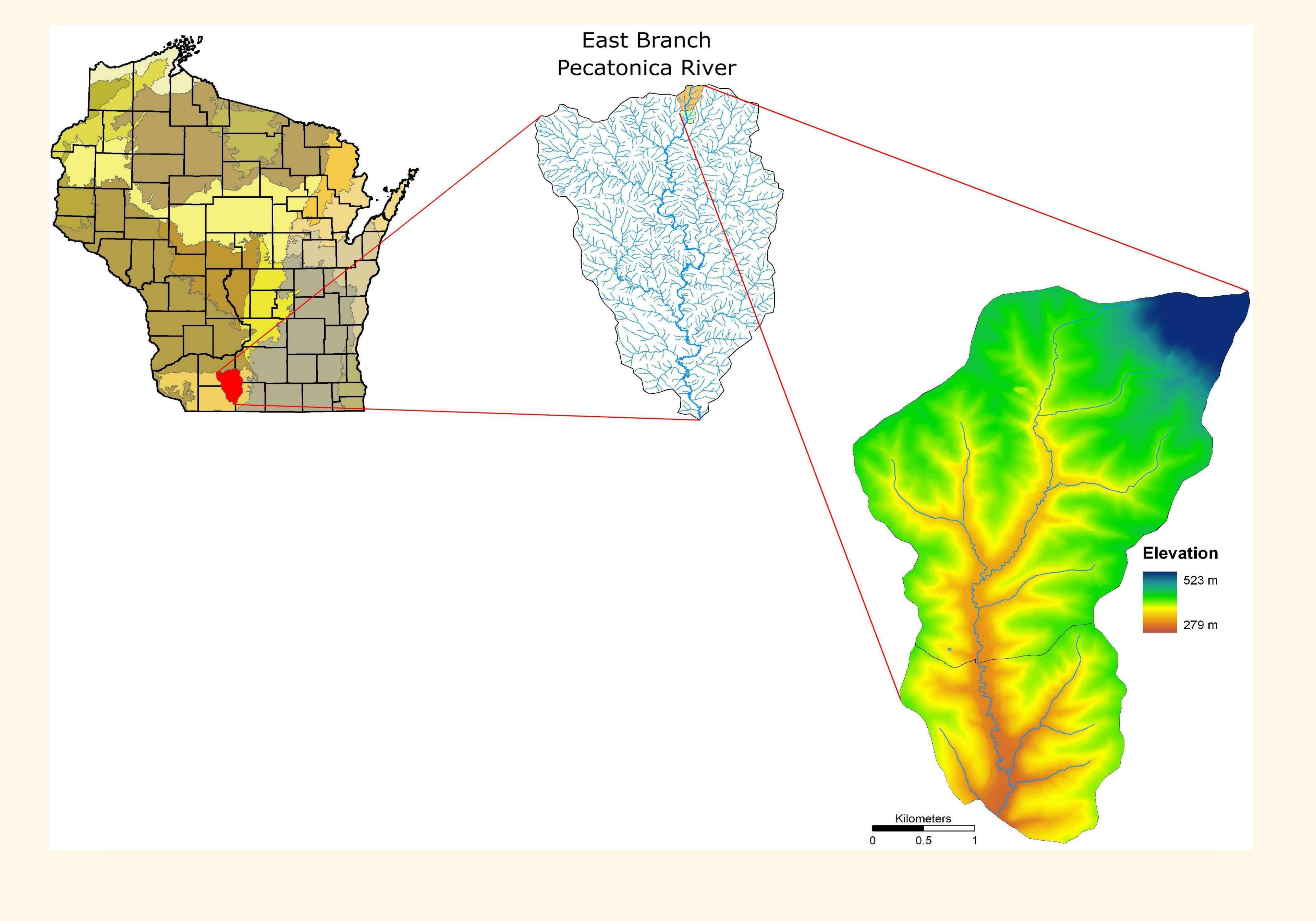
3911 FISH HATCHERY ROAD

FITCHBURG, WI 53711

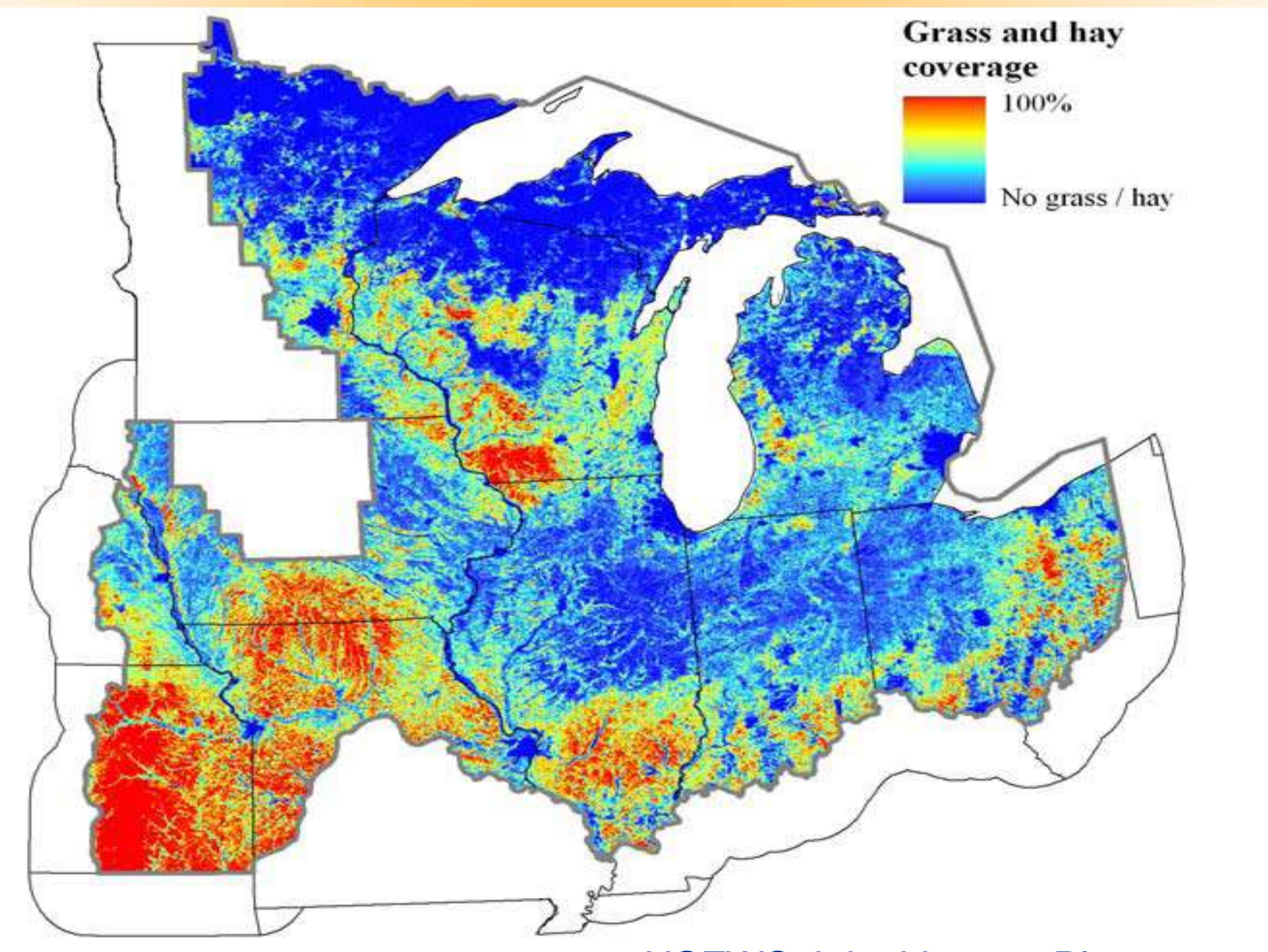
ROBERT.HANSIS@WISCONSIN.GOV

Or....WHERE'S THAT DANG REFERENCE REACH





SW Wisconsin Grasslands



USFWS Joint Venture Plan 2007

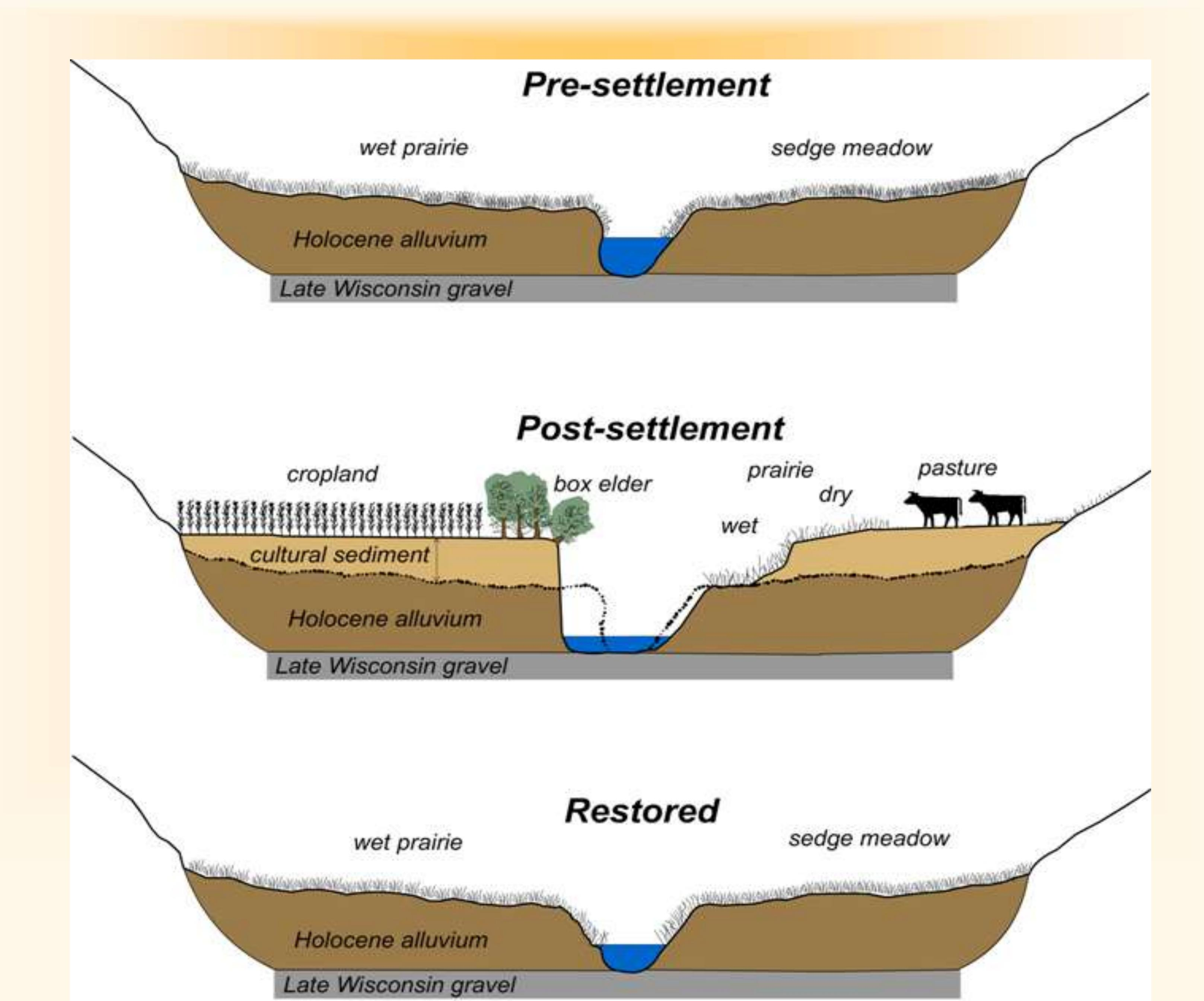


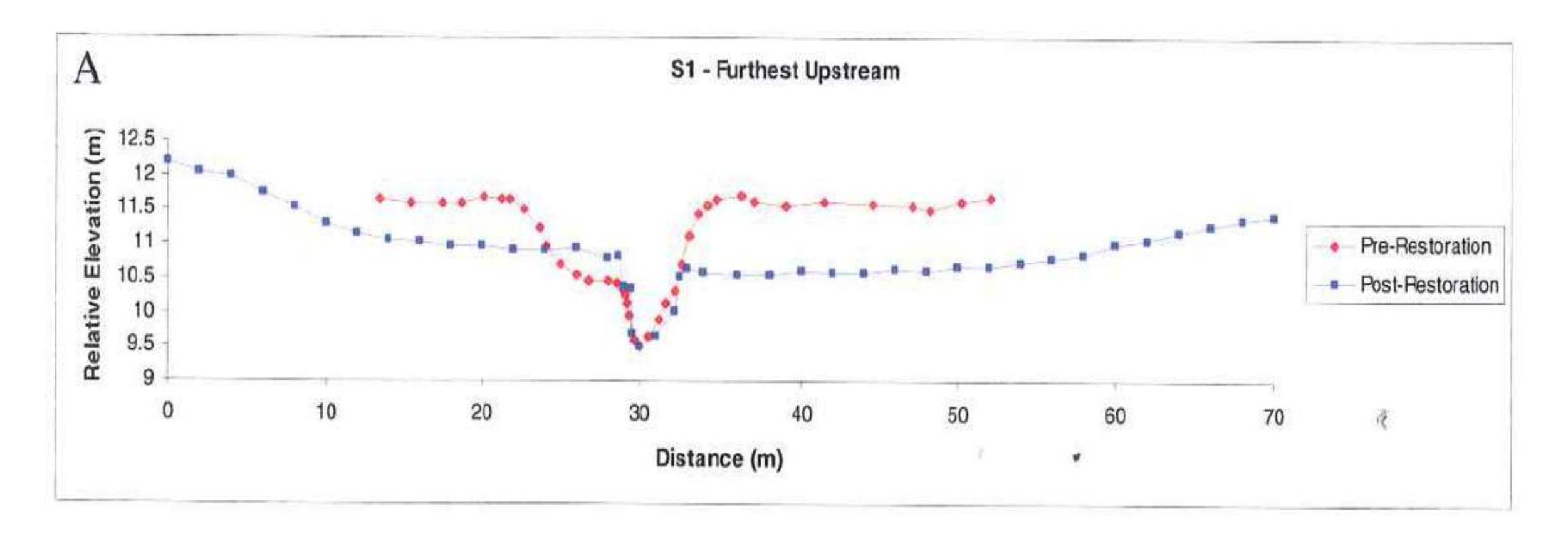


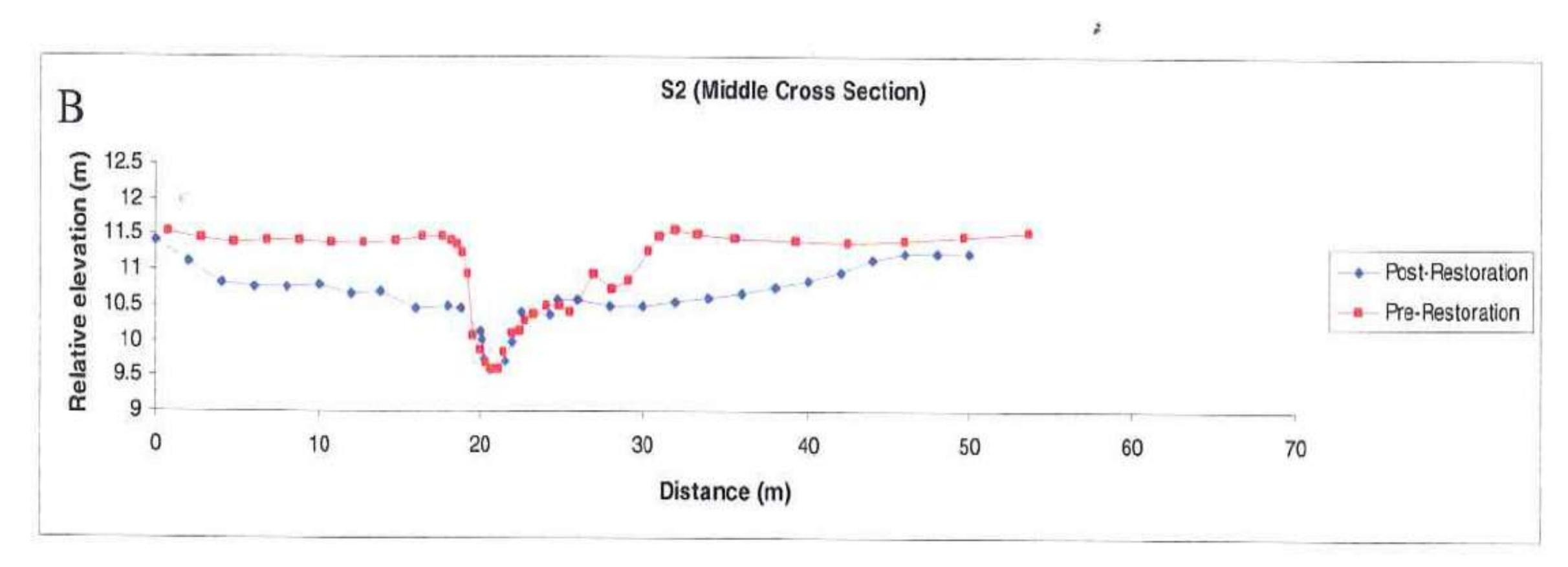


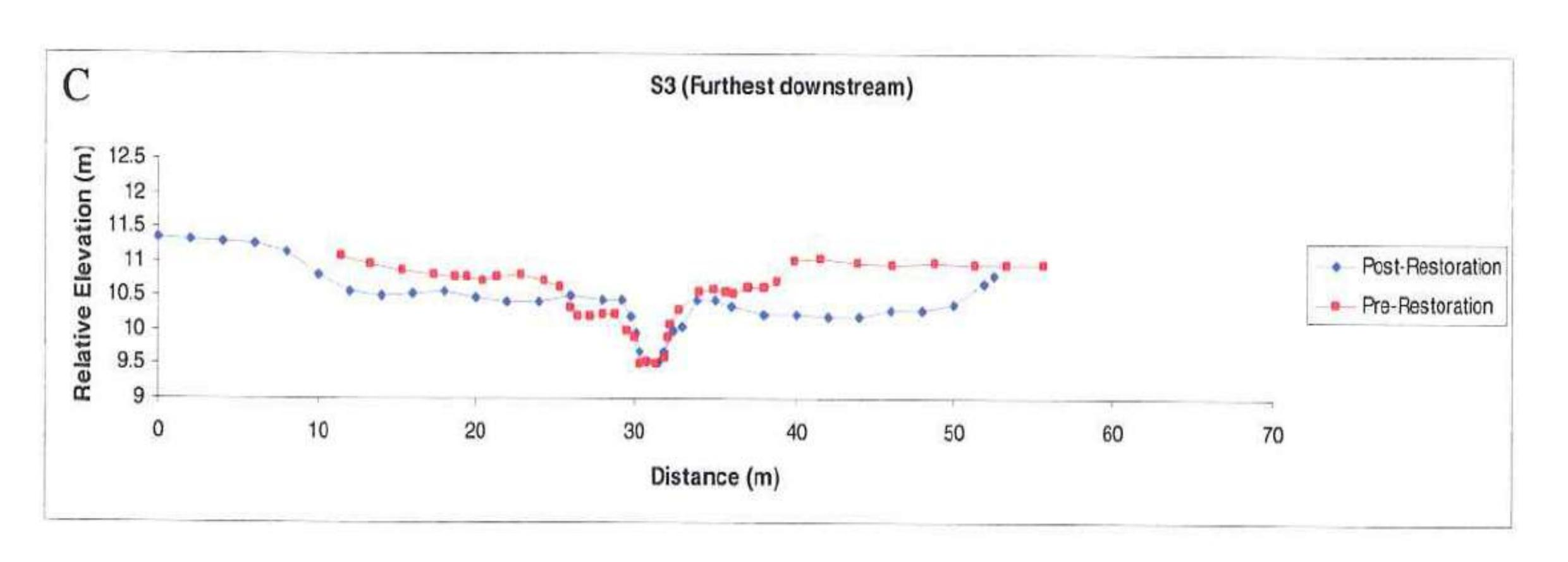













PRE-RESTORATION




POST-RESTORATION



The premodern alluvial soils in Coon Creek Valley have a thick black surface horizon and consequently may be traced laterally with great detail, which permits restoration of the surface as it existed before the inception of accelerated sedimentation.







WATERSHED LAND USE

Cropland 38%

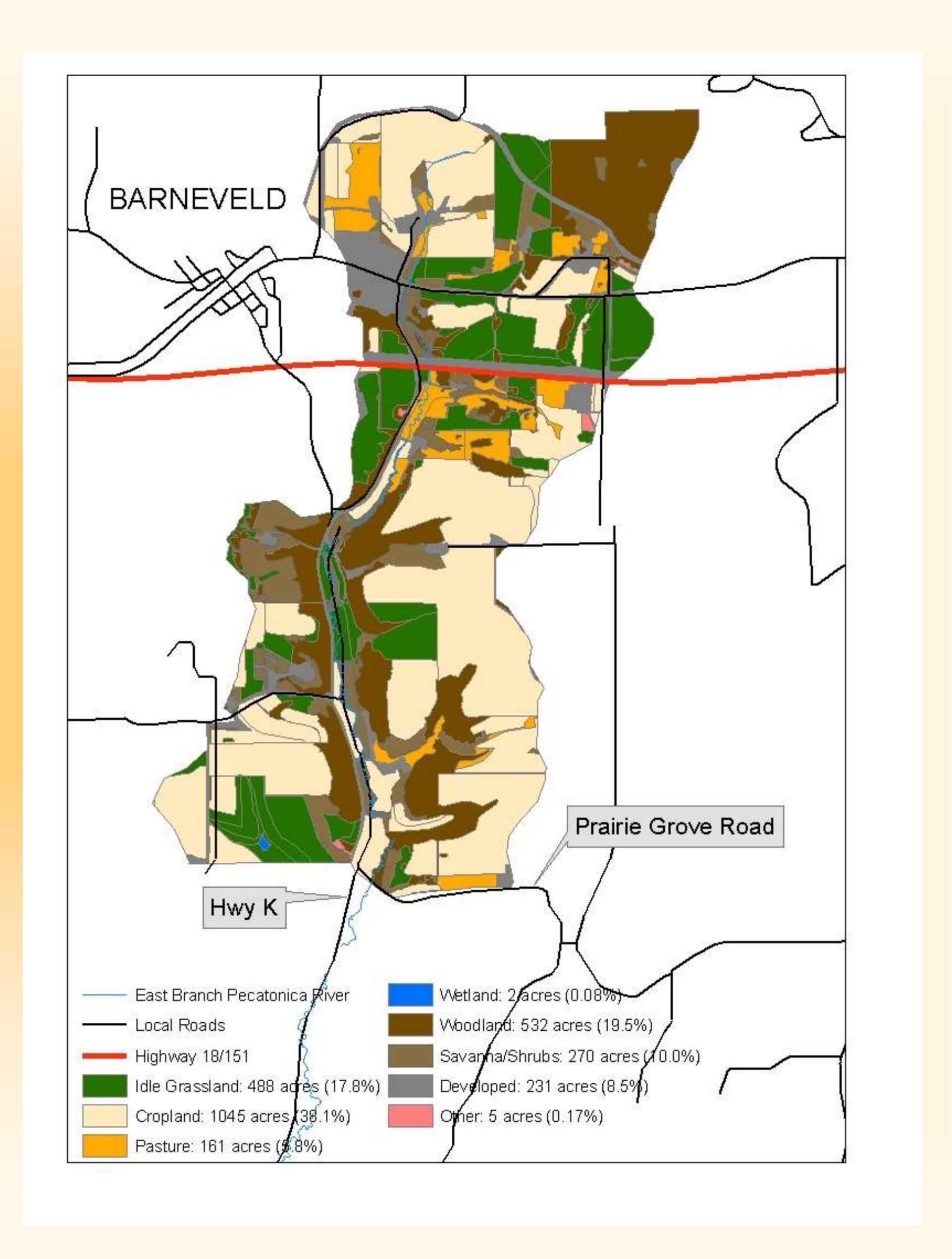
Developed 8.5%

Grasslands/Woods 53%

WATERSHED AREA:


5 SQUARE MILES=

13 SQ KILOMETERS



























- Water quality improvement
- Nutrient cycling
 - P and sediment source removal
 - N processing during flooding

Flood peak attenuation

Modeled 50 cm drop in flows up to Q_{25} (Ferguson, 2009)

System wide approach? (Woltemade, 1994)

- Biodiversity
- >50 NATIVE PLANTS SPECIES IN YR 1
- FROGS AND TOADS

Carbon sequestration
 Increased biomass underground?

• Recreation

Easier fishing
Bird watching –grassland birds

AestheticGrass or trees?

Soil resource
 Is it worthwhile to put soil back where it came from?

FOSTERING NEIGHBORHOOD RELATIONS



• Education

- E Br Pecatonica Hydroecology Observatory
- Three MS
- One PhD
- River Crossing School
- Tourist attraction

THINGS WE WOULD HAVE LIKED TO STUDY BUT COULDN'T

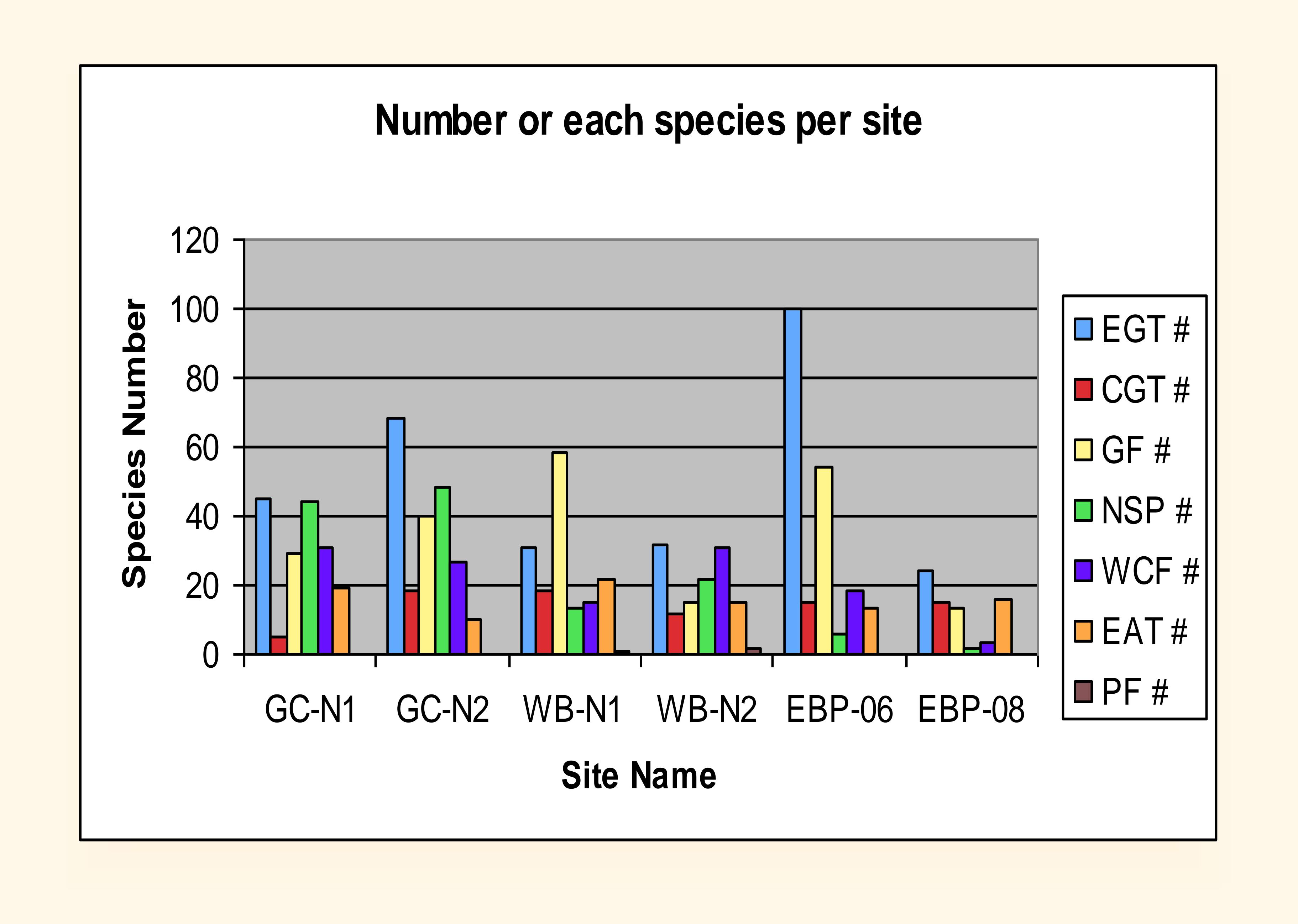
- Plant response
- Inundation analysis
- Water quality—Nutrient measurements
- Birds
- Geomorph
- Control reach



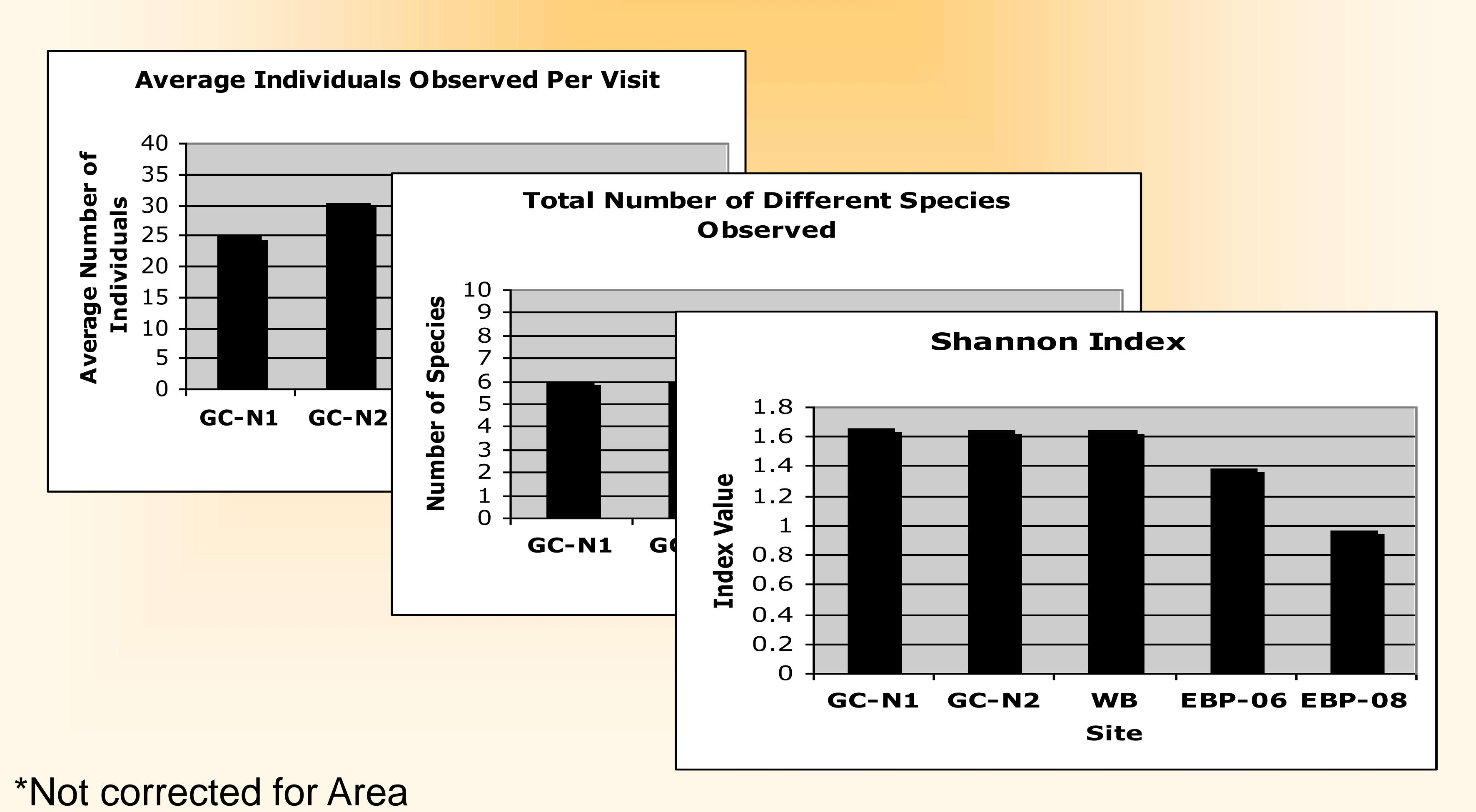


HERP RESPONSE





Night Survey Data Results '08



PARTNERS

The Nature Conservancy
Wisconsin Waterfowl Association
Department of Natural Resources
US Fish and Wildlife Service
LMS Construction
UW Madison
Iowa County Highway Department

Iowa County Highway Department
Town of Brigham
River Crossing Charter School

Mt Horeb High School Ecology Club

Alliant Energy

B & C Excavating—Barneveld

The Prairie Enthusiasts